

View auction details, updates, farm video, or more pictures at: www.ares-ia.com

156 Acres m/l, Benton County, IA Elmer Stein Farm

Date: December 6, 2022 Time: 10:05 am Auction Site: Keystone Turner Hall

Address: 91 2nd St. Keystone, IA

Auction Information Method of Sale:

This property will be offered at PUB-LIC AUCTION as a single parcel. The bid will be per acre and will be multiplied by their respective acres of 156 to determine total sale price. If you can not be present at this auction, you may bid online, by phone, or by a confidential proxy bid. Please contact agents to make arrangements prior to auction day. Sellers have every intention of selling this property, but reserves the right to reject any and all bids.

Sellers:

Randy Stein, Greg Stein, Darby Stein, Brenda Krause, & Pamela Lawless <u>Agency:</u>

Appraisal and Real Estate Services and their representatives are Agents of the Seller.

Terms:

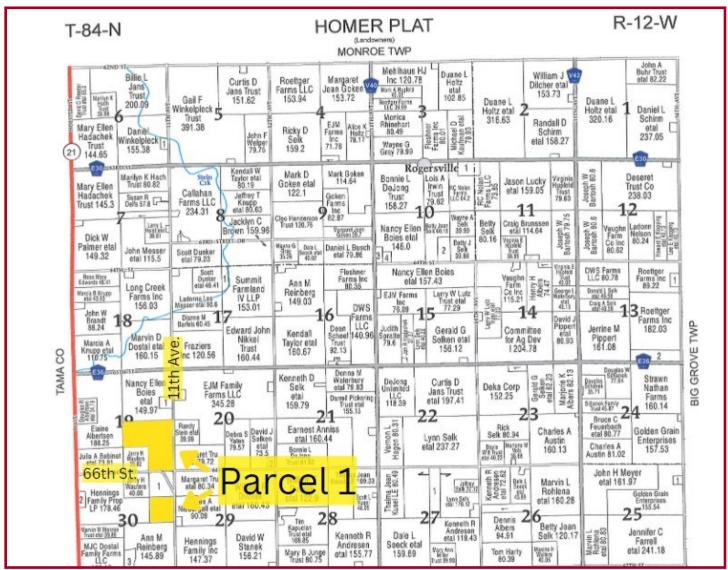
High bidder of real estate to pay 10% of the purchase price to Appraisal & Real Estate Services Trust Account on December 6, 2022. Successful bidder will sign a Real Estate Agreement providing full cash settlement on or before January 15, 2023 or after any objections to title have been cleared. Successful bidders are purchasing with no financing contingencies and must be prepared for cash settlement of their purchase. Final settlement and payment of the balance of purchase price to be by cashier's check or wire transfer at closing on January 15, 2023.

Jammie W. Howard, Broker Cell: 319-231-4484 jwhoward@traer.net www.appraisalandrealestateservices.com Contact for more Information: Appraisal & Real Estate Services 504 Second St. Traer, IA 50675 Office: 319-478-2990 Formal termination of the lease has been made. Buyer will take possession at closing subject to lease with full possession March 1, 2023. Sellers to keep all lease payments from prior crop season. Taxes will be prorated to date of closing. <u>Possession:</u>

At Closing on or before January 15, 2023 subject to lease with full possession being March 1, 2023. Farm Located: Sections 19 & 30 of Homer Township in Benton County, Iowa. Farm is located approximately 6 miles northwest of Keystone, Iowa.

The information gathered for this brochure is from sources deemed reliable, but cannot be guaranteed by ARES or its staff.

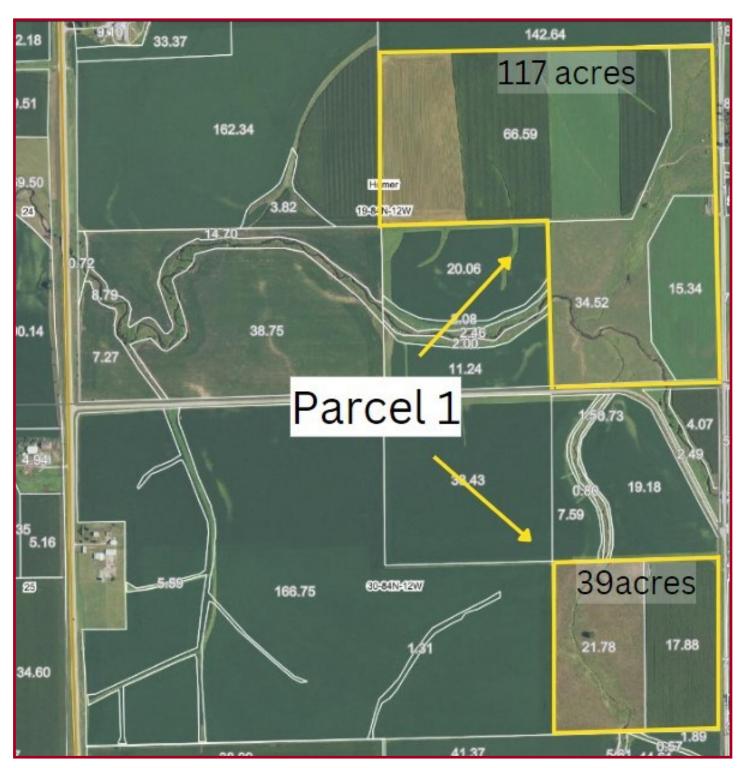
Plat Map:



Announcements:

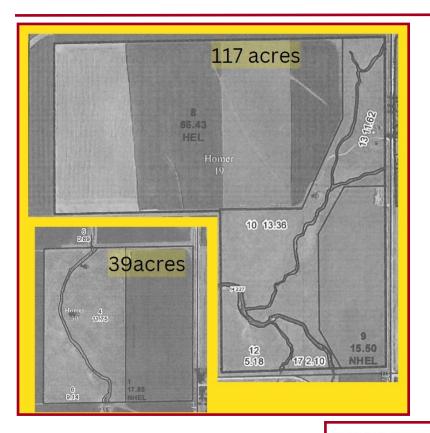
Property information provided herein was obtained from sources deemed reliable, but Appraisal and Real Estate Services makes no guarantees as to its accuracy. All prospective bidders are urged to fully inspect the property, its condition and to rely on their own conclusions. The property is being sold "As Is—Where Is" and the buyers are purchasing subject to any easements or restrictions recorded. Any announcements made auction day by Appraisal and Real Estate Services will take precedence over any previous printed material or oral statements. Bidding increments are solely at the discretion of the Auctioneer. All acreage figures are based on information currently available, but they are not guaranteed.

Jammie W. Howard, Broker Cell: 319-231-4484 jwhoward@traer.net www.appraisalandrealestateservices.com Contact for more Information: Appraisal & Real Estate Services 504 Second St. Traer, IA 50675 Office: 319-478-2990



Aerial Photo: Parcel 1

Jammie W. Howard, Broker Cell: 319-231-4484 jwhoward@traer.net www.appraisalandrealestateservices.com Contact for more Information: Appraisal & Real Estate Services 504 Second St. Traer, IA 50675 Office: 319-478-2990



FSA Map/Soil Map:

Property Information:

- 156 +/- taxable acres
- 99.81 +/- tillable acres
- 56.19 +/- pasture acres
- 88.5 CSR2 on tillable acres
- 82.8 CSR2 on pasture acres

Legal Description:

N 1/2 of the SE 1/4 & SE1/4 SE1/4 of Section 19, & SE1/4 NE1/4 Section 30, all in Township 84 North, Range 12 West of the 5th P.M., Benton County, Iowa. Actual Legal to be determined by abstract.

Parcel Numbers:

63001700 & 59016150 Net Real Estate Taxes: \$4,544/year

FSA Data-Estimated:

To be determined by FSA when property is split from the total farm. See attached information on total farm.

24 NO 20 (21) 25 31 ©2022 AgriDate: In 36 State lowa County: Benton 19-84N-12W Location: Township: Home Acres: 99.81 Date 10/18/2022 **Suret** Soils data provided by USDA and NRC Area Symbol: IA011, Soil An Non-Irr Class Percent of field CSR SR2 ho: cre Kenyon loam, 5 to 9 Soil Description Percent of field 830 24.87 24.9% ille 85 72 CSR2* CSR Code Clas opes Kenyon loam, 5 to 9 percent slopes, eroded silty clay loam, 5 to 9 percent 23.69 23.79 ille 90 75 83C2 2.05 2.1% Ille 84 70 opes silty clay loam, 2 to 5 percent 90 377B 20.54 20.6% lle 94 Saude Ioam, 5 to 9 percent slopes 40 177C 1.55 1.6% Ille 50 Colo-Ely complex, 0 to 5 percen 18 13.52 13.5% llv 86 68 Tama silty clay loam, 2 to 5 percent slopes 95 95 silty clay loam, 2 to 5 120B 0.99 1.0% lle 19B 9.62 9.6% lle 95 95 opes 88.5 78 Colo silty clay loam to 2 perce slones Weighted Average 2.52 33 3.0% 2.98 llv 78 80

Soils Map

Jammie W. Howard, Broker Cell: 319-231-4484 jwhoward@traer.net www.appraisalandrealestateservices.com

Contact for more Information: Appraisal & Real Estate Services 504 Second St. Traer, IA 50675 Office: 319-478-2990

FSA Farm Data: Entire Farm

louio				6 Da	tmont of A	vrio			FARM:	
Benton					tment of Ag	-			Crop Year:	8/23/22 11:53 AM 2022
				Farm Service Agency bbreviated 156 Farm Record						2022 1 of 2
	s is data extracted	I from the web f contained in th	arm database.	Because o	f potential m	essaging fa	ailures in MID	AS, this data i rds.	-	teed to be an accurate
Operator Name Farm Identifier										
Farms Associate 2738, 8066	ed with Operato	r:								
ARC/PLC G/I/F E	iligibility: Eligibi	le								
CRP Contract N	umber(s): None									
Farmland	Cropland	DCP Cropland	WBF		NRP	EWP	CRP Cropland	GRP	Farm Status	
195.46	130.94	130.94	0.0		0.0	0.0	0.0	0.0	Active	
195.40	150.54	130.34	0.0		0.0	0.0	0.0	0.0		-
State Conservation	Other Conservation	Effective DCP Cropia			IPL/FWP	Nati So				
0.0	0.0	130.94	0.0		0.0	0.0	0			
					ARC/PLC					
PLC		ARC-CO	A	RC-IC		PLC-Defa	ult	ARC-CO-D	efault	ARC-IC-Default
NONE	C	OATS , CORN		NONE		NONE		NONE		NONE
					i					
		ise		PLC		CC-505				
Crop		eage		Yield 73	URP	Reduction 0.00	•			
OATS		2.1		73 152		0.00				
CORN		5.5		192		0.00				
Total Base Acres	». 9/	7.6						·····	64 - waaran dagaa ahaa ahaa ahaa ahaa ahaa ahaa aha	
Tract Number: 6	33 De	scription A9;	SEC30-84-12	HOMER						
FSA Physical Lo	cation : Bent	on, IA	А	NSI Phys	sical Locati	on: Bentor	ı, IA			
BIA Range Unit I										
HEL Status: N		ural commodity	planted on un	determine	ed fields					
Wetland Status:		erminations no								
WL Violations:	None									
Farmland	Croplan	d DCF	Cropland	WBI	•	WRP	E	WP	CRP Cropland	GRP
39.66	17.88		17.88	0.0		0.0	(0.0	0.0	0.0
State	01	her	Effective		Double				Native	
Conservation		rvation	DCP Croplan	d	Cropped		MPL/FWP	•	Sod	
0.0	0	.0	17.88		0.0		0.0		0.0	
Crop		Base Acreage		PLC Yield	CCC-5 CRP Redu					
		4.4		73	0.00					
OATS		8.9		152	0.00					
OATS										
CORN		13.3								
CORN	Base Acres:	13.3								
CORN	Base Acres:						ormation		lason	Lekin Agent/Auctic
CORN Total I Jammie W. H	Base Acres:						ormation e Service			Lekin, Agent/Auctic
CORN Total I Jammie W. H Cell: 319	Base Acres: Howard, Bro	oker		Appra	isal & Re	al Estat		es		Cell: 641-751-4227
CORN Total I Jammie W. H Cell: 319	Base Acres: Howard, Brc 9-231-4484 d@traer.ne	oker t		Appra 504 S	isal & Re	al Estat Traer,	e Service IA 5067	es		

FSA Farm Data: Entire Farm

lowa Benton

U.S. Department of Agriculture Farm Service Agency Abbreviated 156 Farm Record FARM: 1044 Prepared: 8/23/22 11:53 AM

Crop Year: 2022

Page: 2 of 2

CDD

DISCLAIMER: This is data extracted from the web farm database. Because of potential messaging failures in MIDAS, this data is not guaranteed to be an accurate and complete representation of data contained in the MIDAS system, which is the system of record for Farm Records.

Tract Number: 634

Report ID: FSA-156EZ

Description A9,B9; SEC19-84-12 SEC20-84-12 HOMER

ANSI Physical Location: Benton, IA

FSA Physical Location : Benton, IA

BIA Range Unit Number:

HEL: conservation system is being actively applied

Wetland Status: Wetland determinations not complete

WL Violations: None

Farmla		Cropland	DCP Cropland	WBP	w	RP	EWP	CRP Cropland	GRP
155	5.8	113.06	113.06	0.0	C	0.0	0.0	0.0	0.0
State Conserva		Other Conservation	Effective DCP Cropland	ł	Double Cropped	MPL/	FWP	Native Sod	
0.0		0.0	113.06		0.0	0.	0	0.0	
		_							
)	Crop	Base Acreage		PLC Yield	CCC-505 CRP Reduction				
(OATS	27.7		73	0.00				
(CORN	56.6		152	0.00				
1	Total Base Ac	:res: 84.3							

Jammie W. Howard, Broker Cell: 319-231-4484 jwhoward@traer.net www.appraisalandrealestateservices.com Contact for more Information: Appraisal & Real Estate Services 504 Second St. Traer, IA 50675 Office: 319-478-2990

Parcel 1: Photos





Jammie W. Howard, Broker Cell: 319-231-4484 jwhoward@traer.net www.appraisalandrealestateservices.com Contact for more Information: Appraisal & Real Estate Services 504 Second St. Traer, IA 50675 Office: 319-478-2990



Reasons to Choose Appraisal & Real Estate Services

- Over 50 years of combined experience: Residential, Commercial & Ag Properties.
- Expertise in local market gives you an educated market analysis at no charge.
- Large marketing area since we are a member of both, Northeast Iowa Regional Board of Realtors MLS and Mid-Iowa Regional Board of Relators MLS.
- Successful record auctioning farm land with online bidding.
- Large community performance with small town charm.

www.ares-ia.com or www.midwestlandauctions.com

Jammie W. Howard, Broker Cell: 319-231-4484 jwhoward@traer.net www.appraisalandrealestateservices.com Contact for more Information: Appraisal & Real Estate Services 504 Second St. Traer, IA 50675 Office: 319-478-2990